


# Coyote Valley Open Space Preserve Public Access Improvements Project

Citizen's Advisory Committee Update September 27, 2021





#### **Project Updates**

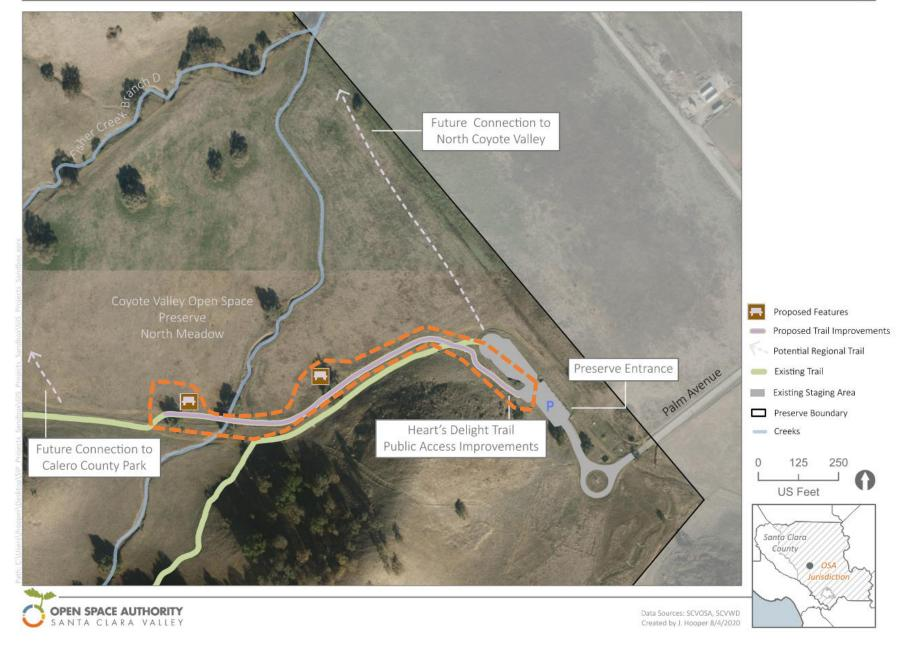
- Previous public meetings include a joint Use &
  Management Committee/ CAC in October 2018 and Use and Management Committee in February 2021
- Staff review of biological and cultural inventories, and draft-concept design underway, seeking feedback
- Next Steps:
  - Provide design/engineering consultants direction for concept design. Begin CEQA process.
  - Continue public outreach through website, email notifications, Board of Directors, CAC meetings.
  - Please continue refer the public to our website for the latest project information!

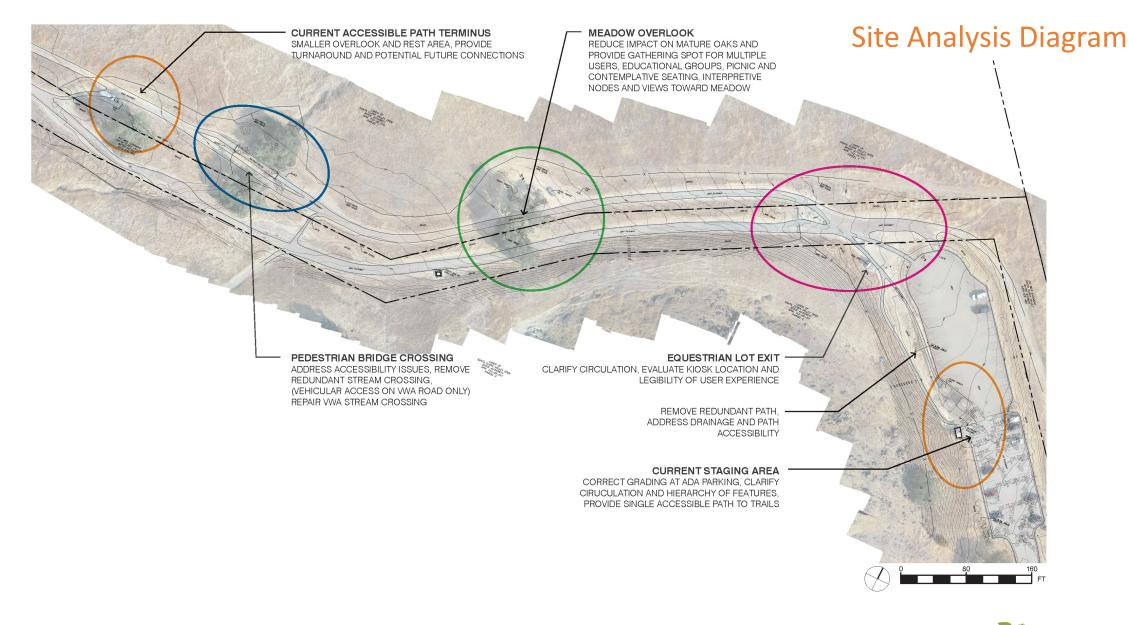


#### **Project Updates**

- Initial inventory, analysis phase
- Draft-concept design /costing
- Cultural resources report
- Biological resources report
- Pre-CEQA analysis
- Continued tribal engagement (pre-AB 52)
- Phase 1 scope: accessible trail and related amenities









#### **Project Goals and Objectives**

- Provide equitable public access connecting people to nature on and long the Heart's Delight trail
  - Retrofit existing trail to meet ABA guidelines. Connect from ADA parking to use area.
  - Provide new accessible features (trail, use areas, interpretive elements, signage and wayfinding)
  - Consider wayfinding and user experience. Provide new accessible signage and wayfinding
  - Incorporate the Authority's JEDIA goals into project
- Protect and highlight existing natural features (natural and cultural)
  - Protect tree roots from compaction
  - Clearly delineate day use areas and meadow
  - Phase 2 archeology investigation and tribal engagement
  - Minimize biological impacts
  - Remove redundant roadways, increase habitat through revegetation
- Utilize funds and meet the spirit of Valley Water Grant funds originally awarded for "Outdoor Education Center" project
  - Complete project construction by June 30, 2024



#### Improvement Amenity Areas CURRENT ACCESSIBLE PATH TERMINUS SMALLER OVERLOOK AND REST AREA, PROVIDE USERS, EDUCATIONAL GROUPS, PICNIC AND **Heart's Delight Trail Improvements** CONTEMPLATIVE SEATING, INTERPRETIVE NODES AND VIEWS TOWARD MEADOW Provide ABA accessible trail Reduce trail width by removing redundant road system. Narrow road and revegetate edges **Trail Extension and Overlook** Provide an additional segment of ABA compliant trail Provide additional small **Heart's Delight Picnic Area** overlook with seating Provide ABA accessible day use area and interpretation accommodating a variety of group CLARIFY CIRCULATION, EVALUATE KIOSK LOCATION AND sizes LEGIBILITY OF USER EXPERIENCE Protect Oak tree roots from compaction REMOVE REDUNDANT PATH ADDRESS DRAINAGE AND PATH Delineate boundary between meadow **Central Gathering Area** Provide new amenities such as Reconfigure to make ABA interpretation, seating, picnic tables accessible and enhance user entry experience New bench seating Replace/remove existing shade structure Replace/relocate information kiosk SITE OVERVIEW DIAGRAM Bring ADA parking up to code



#### Framing Questions

- Which of the proposed public amenity areas are priorities?
- What level of built features are appropriate for this project/preserve?
- How does this project fit in to future Coyote Valley Conservation Area Master Plan and regional planning efforts?



### Schedule

| Milestone  | <b>Expected Completion Date</b> | Complete |
|--|---------------------------------|----------|
| Public Outreach  | Ongoing                         |          |
| Site Inventory and Analysis                            | Q4 2021                         | Pending  |
| Concept Design Phase                                   | Q4 2021                         | Pending  |
| Schematic Design Phase                                 | Q1 2022                         |          |
| Completion of CEQA Analysis and Documentation          | Q4 2022                         |          |
| Design and Construction Documents Complete, Permitting | Q1 2023                         |          |
| Construction Bidding and Contract Negotiation          | Q2 2023                         |          |
| Project Construction                                   | Q3 2023                         |          |
| Preserve Opening                                       | Q2 2024                         |          |

Note: Draft Schedule Only – Subject to Change Based on Design, Permits and Construction



## Budget

| Task   | Activity/Work Product  | Cost        |
|--|--|-------------|
| Pre-planning, Conceptual Design, and Environmental Studies                                   | topographic survey, conceptual design, biological and cultural surveys, pre-con surveys, site visits                   | \$85,000    |
| Environmental Planning, CEQA   | CEQA documentation   | \$85,000    |
| Design, Engineering, Permitting  | construction documents, architecture, interpretive design, permit strategy and County of Santa Clara applications/fees | \$200,000   |
| Construction (ABA accessible trail, picnic/use areas, interpretive features, and wayfinding) | construction (labor, materials, overhead, markup, etc.) to complete project  | \$830,000   |
|  | TOTAL PROJECT COST   | \$1,200,000 |

#### **Grants Awarded**

Valley Water: \$200,000 (extension in progress)

Note: All costs are estimates and subject to change.





## Framing Questions and Feedback

- Which of the proposed public amenity areas are priorities?
- What level of built features are appropriate for this project/preserve?
- How does this project fit in to future Coyote Valley Conservation Area Master Plan and regional planning efforts?

